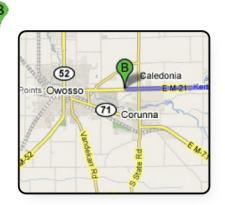
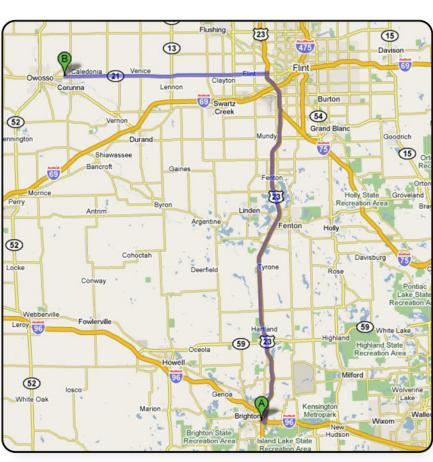


Driving DirectionsFrom Brighton to 2019 E Main St, Owosso, MI 48867

55.0 mi - about 58 min





- Head southeast on I-96 E toward Exit 60A
- 2. Take exit **146B** to merge onto **US-23 N** toward **Flint**About 31 min
- 3. Take exit 118 for M-21/Corunna Rd toward Owosso
- Turn right at Corunna Rd/M-21 Continue to follow M-21 About 26 mins

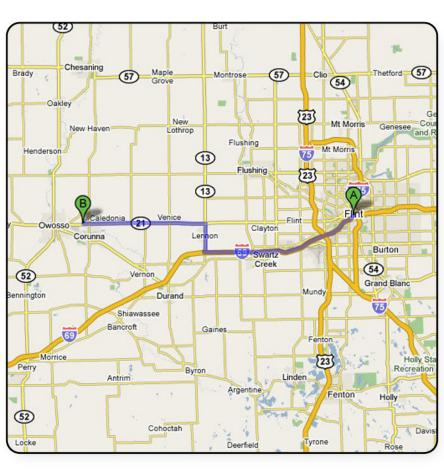
go 0.3 mi total 0.3 mi go 35.1 mi total 35.4 mi go 0.3 mi total 35.7 mi go 19.3 mi total 55.0 mi



Driving DirectionsFrom Flint to 2019 E Main St, Owosso, MI 48867

26.0 mi - about 29 min





- Head southwest on I-69 W
 About 12 mins
- 2. Take exit 123 toward Saginaw
- 3. Turn left at M-13/Sheridan Ave About 4 mins
- Turn left at E Corunna Rd/M-21
 Continue to follow M-21
 About 14 mins

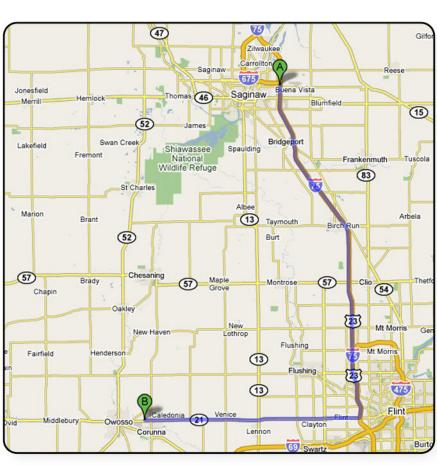
go 13.3 mi total 13.3 mi go 0.3 mi total 13.5 mi go 2.3 mi total 15.8 mi go 10.1 mi total 26.0 mi



Driving DirectionsFrom Saginaw to 2019 E Main St, Owosso, MI 48867

50.8 mi - about 53 mins





- Head south on I-75 S/US-23 S toward Exit 149B
 About 27 mins
- 2. Take exit 118 for M-21/Corunna Rd toward Owosso
- Turn right at Corunna Rd/M-21 Continue to follow M-21 About 26 mins

go 31.3 mi total 31.3 mi go 0.2 mi total 31.6 mi go 19.2 mi total 50.8 mi



Driving DirectionsFrom Lansing to 2019 E Main St, Owosso, MI 48867

35.9 mi - about 41 mins





- 1. Head **north** on **US-127**About 4 mins
- 2. Take exit **82A-B** to merge onto **I-69 E** toward **Flint**About 14 mins
- 3. Take exit **105** for **M-52** toward **Owosso/Perry**About 1 min
- 4. Turn **left** at **M-52**About 16 mins
- Turn right at M-21/W Main St Continue to follow M-21 About 6 mins

go 4.8 mi total 4.8 mi go 16.3 mi total 21.1 mi go 0.4 mi total 21.5 mi go 11.9 mi total 35.9 mi go 2.4 mi total 35.9 mi